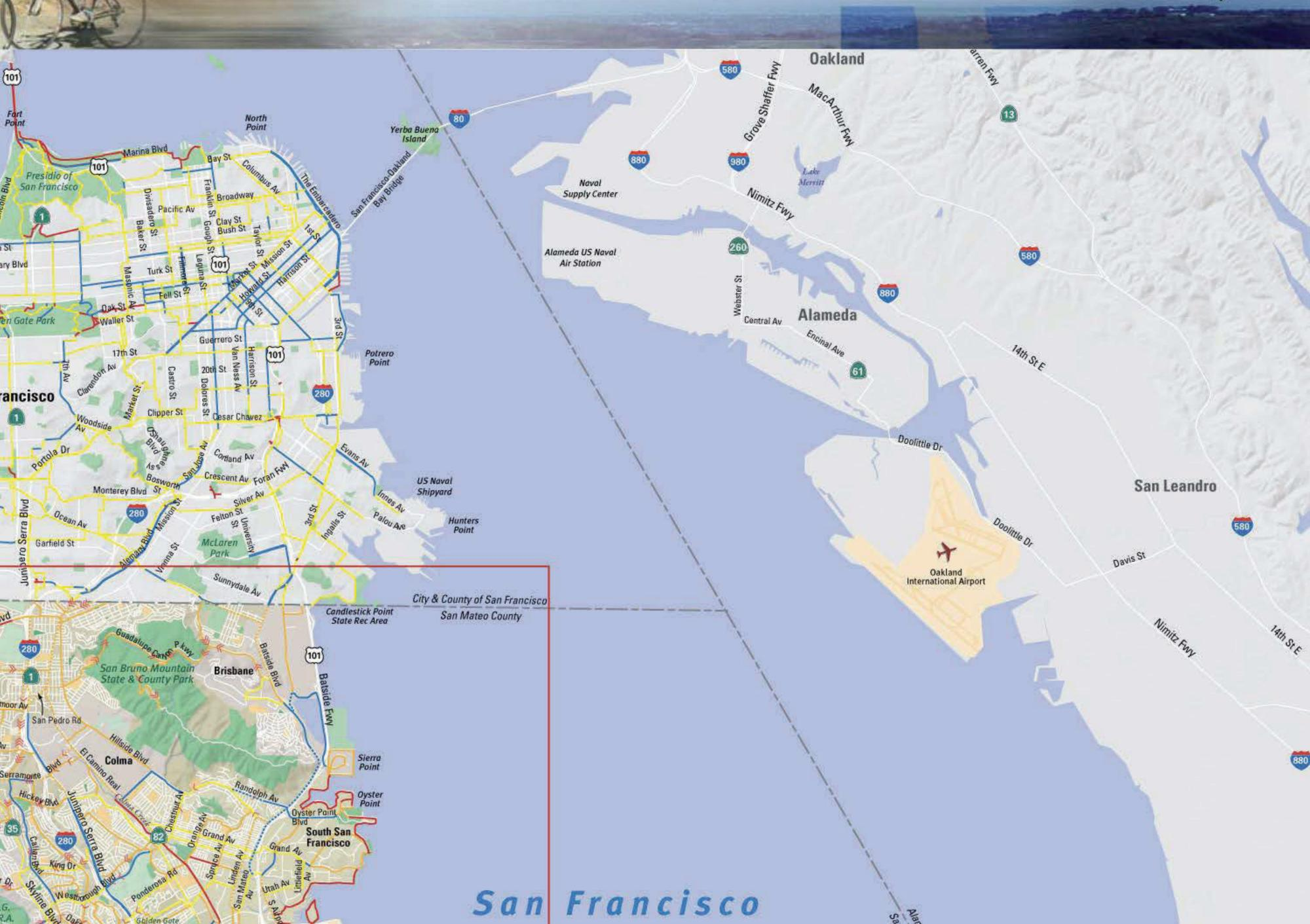
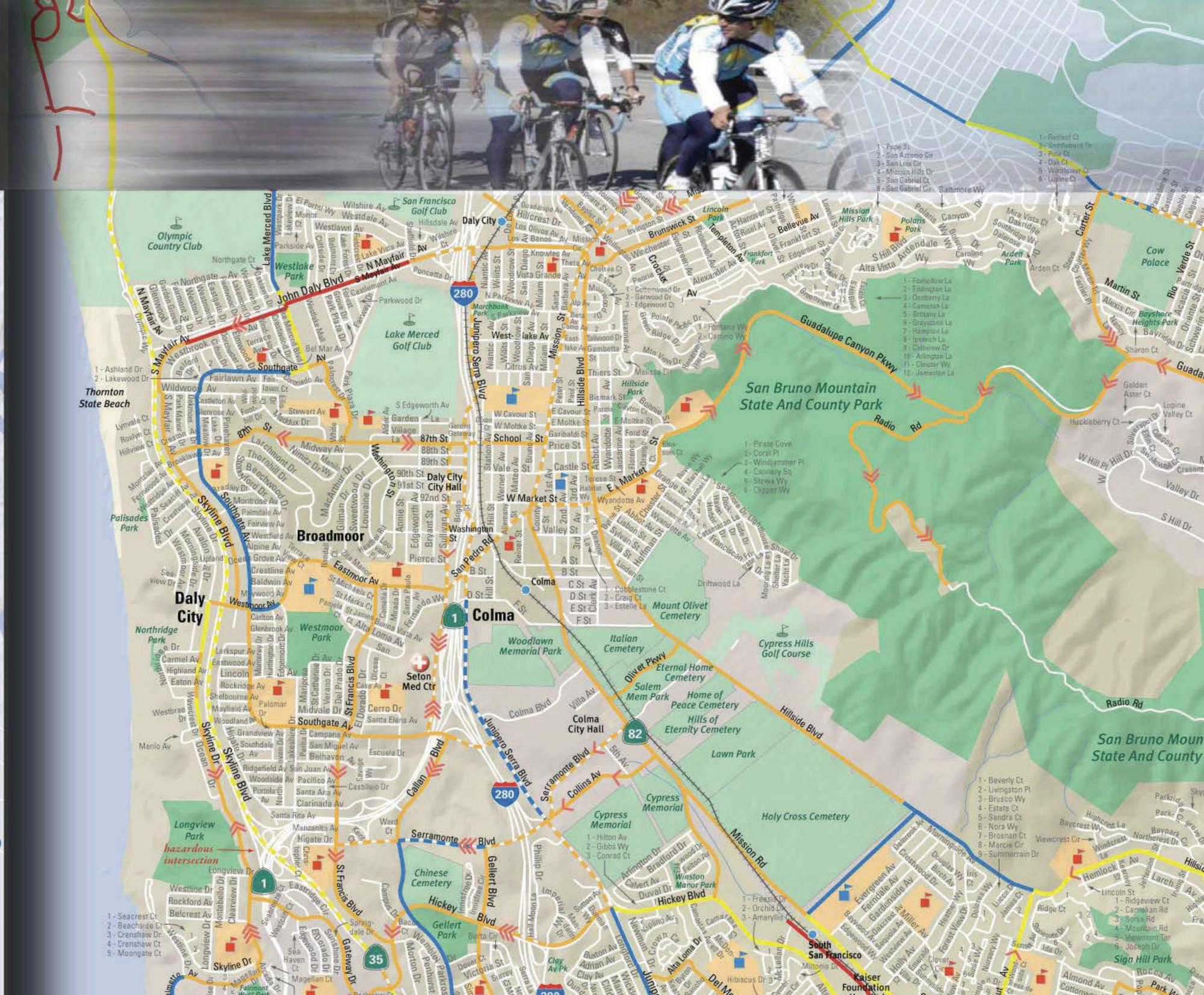


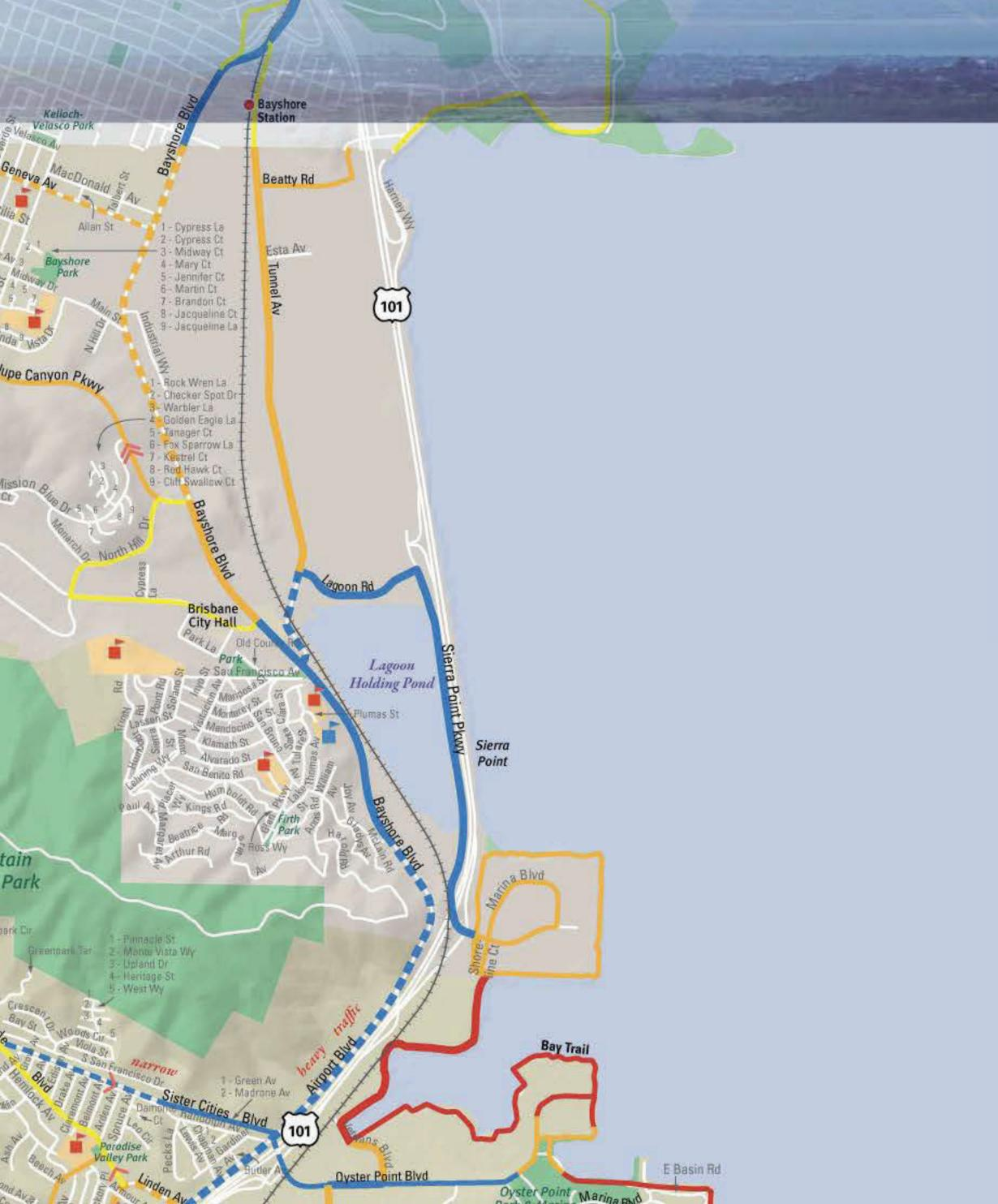


San Mateo County





Northern San Mateo County





Bicycling Routes

Bicycle routes shown on this map reflect designated bikeway classifications combined with cyclist suggested routes.

Class I - Bike Path

Provides a completely separated right of way for the exclusive use of bicycles and pedestrians with cross-flow traffic minimized. The trails are marked and landscaped. Fencing encourages use of designated access points.



Class II - Bike Lane

Provides a striped lane for one-way bike travel on a street or highway. Bike lanes are marked with signs and pavement striping.



Class III - Bike Route

Bicycle Map

COUNTY

San Mateo

On-Road Bike Routes

Off-Road Multi-Use Trails

Half Moon Bay State Beaches

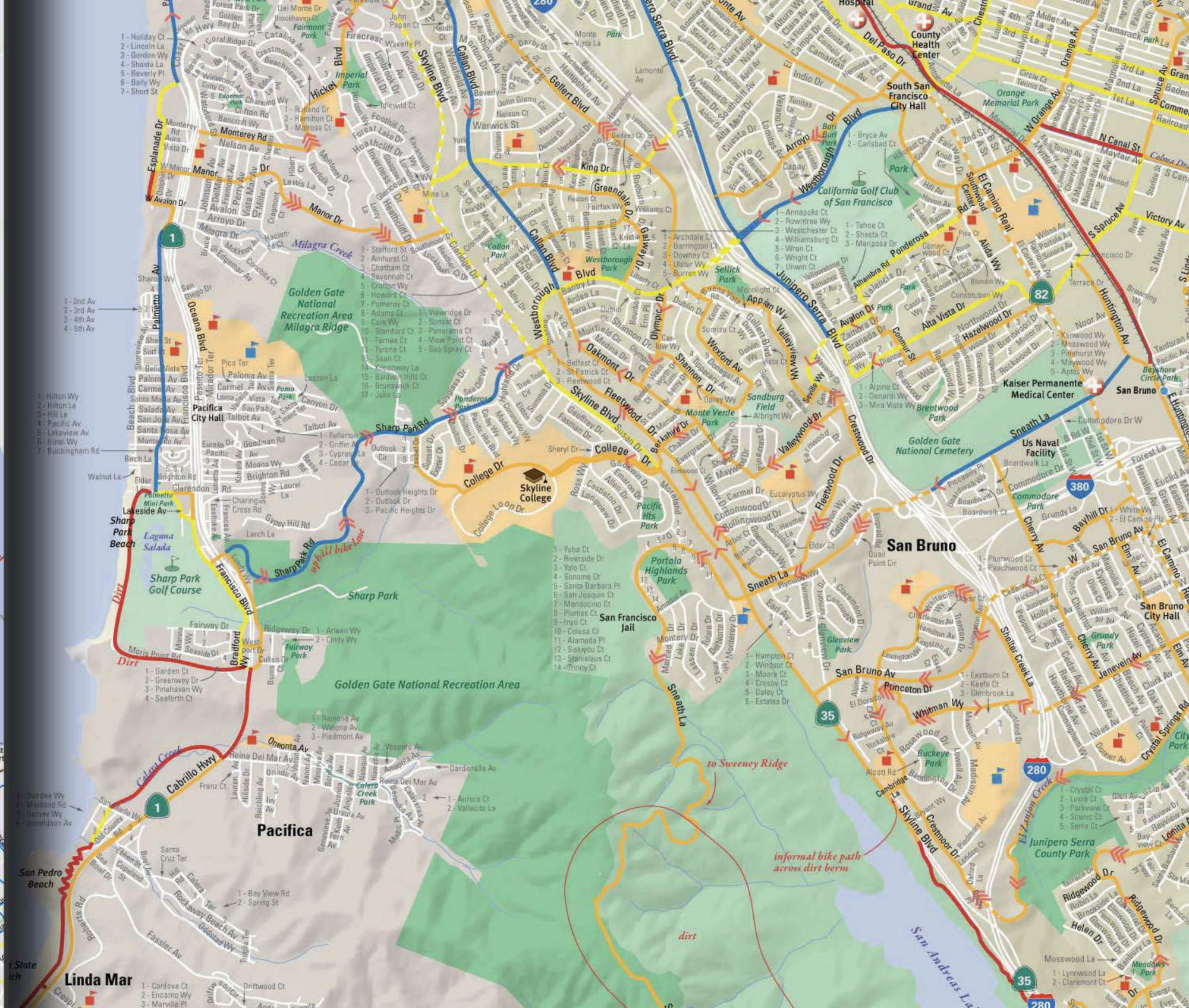
rano Ro

Half Moon Bay



Francis Beach & Campground







Provides for shared use with pedestrian or motor vehicle traffic. Bike routes are marked with signs.

Additional cyclist suggested routes

Routes compiled by cyclists suggesting preferred routes.

Less preferred

Routes of any color that may be less preferable due to high traffic volumes or other conditions.

Light Rail - BART and Caltrain

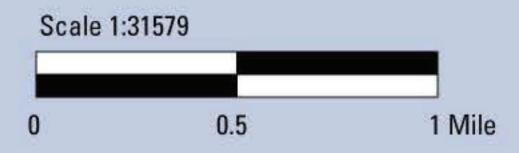
Other Features



< 🔨 Steep slope, Some slope



if High school, other school



Welcome to San Mateo County!

This map shows routes by official classification as well as unofficial routes suggested by cyclists. You may find it helpful in planning your bike commute to work, shopping, and other trips.

This map was compiled by C/CAG using data believed to be accurate; however, a degree of error is inherent in all maps. This map is distributed "AS-IS" without warranties of any kind, either expressed or implied. Your use of this map is at YOUR OWN RISK. C/CAG is not legally responsible or liable for any errors, changes or omissions, or any loss, damages, injury or inconvenience sustained by any person or entity as a result of information contained on this map that result from the use, misuse, or inability to use, or reliance upon this map.

Find more information about bicycling at:

bicycling.511.org

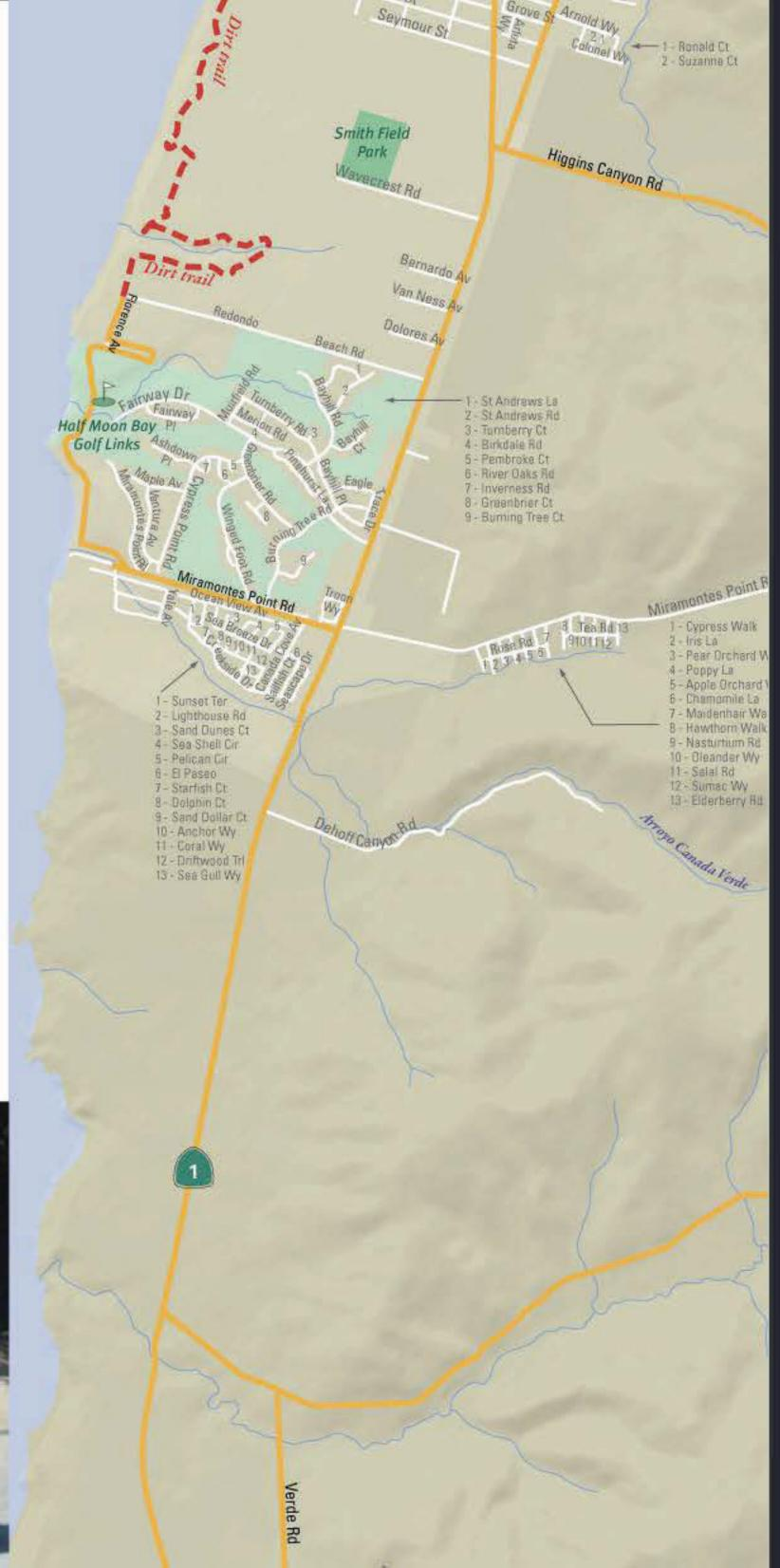
- Bike Mapper Bikes on Transit Parking: racks and lockers Bikes on Bridges Bike Buddy Matching Safety
- Commuting Selecting a bike Bicycle Organizations Bike to Work Day Classes

Produced by the City/County Association of Governments (C/CAG) of San Mateo County (www.ccag.ca.gov).

C/CAG would like to commend past and current members of the C/CAG Bicycle and Pedestrian Advisory Committee (BPAC) for their input and guidance in the production of this map.

Steve Spindler Cartography | Steve@bikemap.com Peter Volz Design | www.volzdesign.com

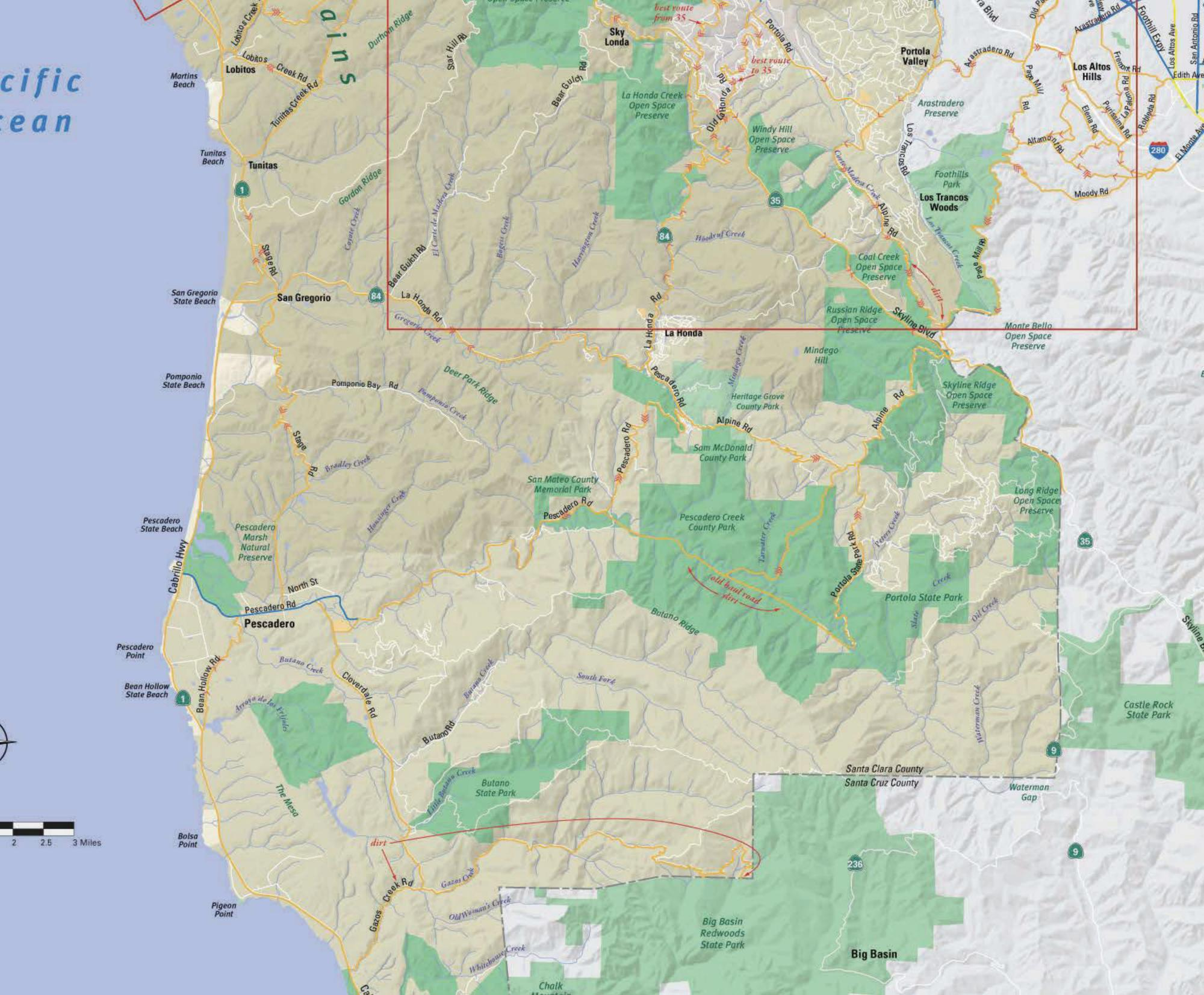


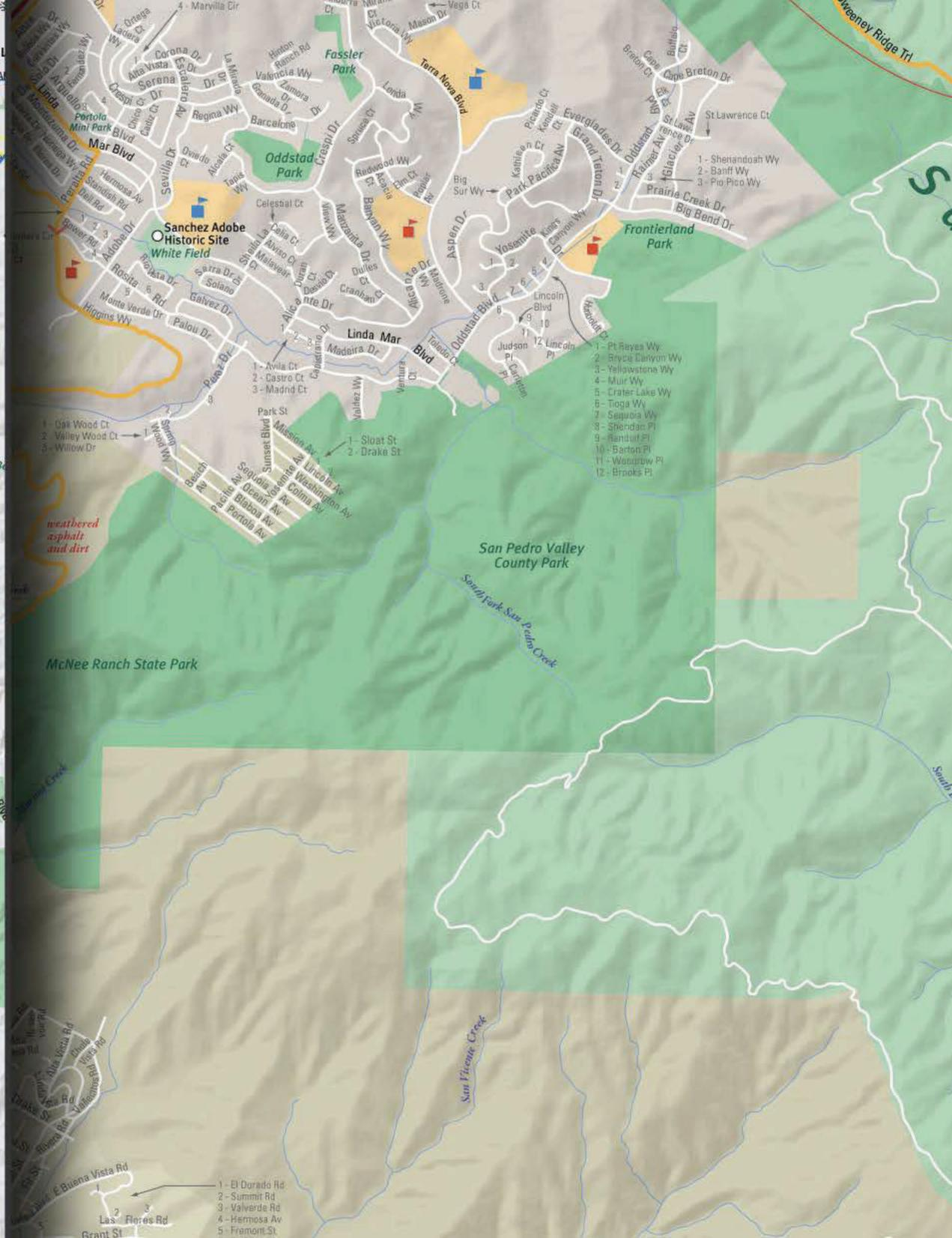






Pa Oc





- Clesinion 1 - Sylvan Ct 2 - Corte Nueva 3 - Corte Dorado 4 - Corte Princesa 5 - Corte Del Sol 6 - Corte Allegre 7 - Corte Camellia

Portola Ro

rdh Bri

194

and Pilanitos Greek

annali pilancing Crede

- - 1 La Mancha Pi 2 Millbrae Cir 3 - View Ter
 - 4 Heidi La
 - 5 Kelly La 6 - Petrini Ct
 - 7 Spring Valley La 8 Easton Wy
 - 9 Terra Linda Ct
 - 10 Lombardi La 11 Sherwood Ct

winding path, watch for oth walkers and joggers - 15 mp

0

Pilarcitos Lake

